

The Alignment Engineering Group **RTK Mapping Presentation – June 4, 2002**

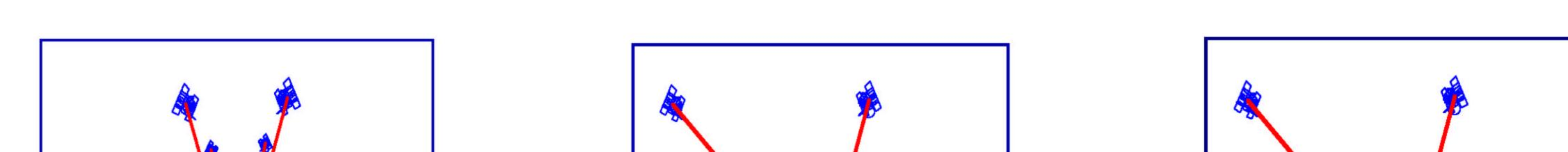
GPS Space Segment The Geometry

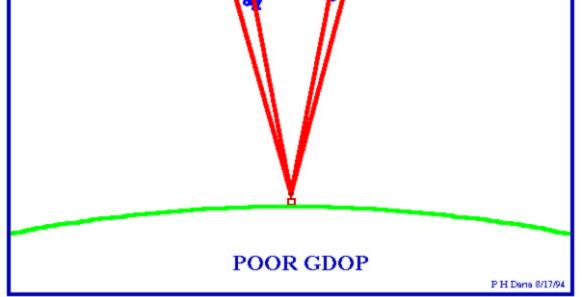
GPS Satellites:

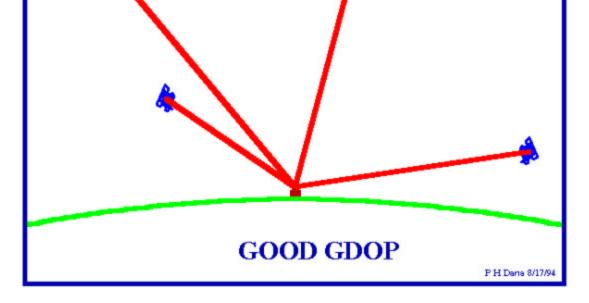


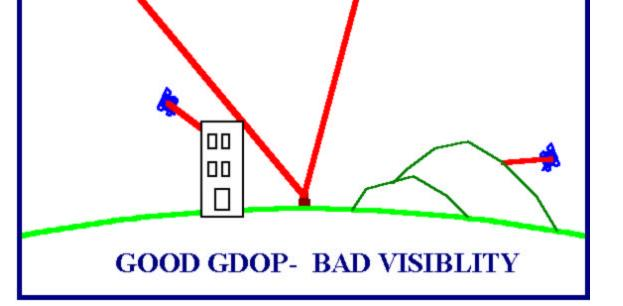


GDOP and Obstructions:









Satellite Visibility for SLAC on June 4, 2002:

